



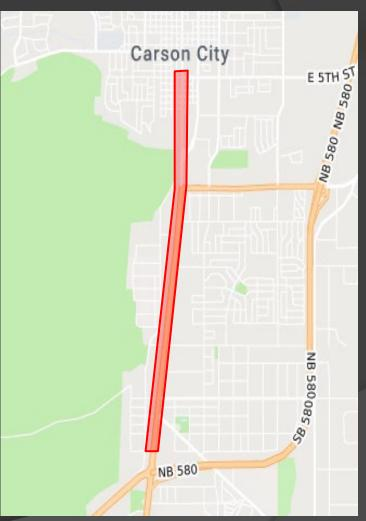
South Carson Complete Streets Project

Regional Transportation Commission March 13, 2019

Presentation Outline



- Project status update
- 30% RTC comment resolution
- Review updated illustrative drawings
- Project schedule update
- Communication tools



Project Limits

Project Status Update



- Public meeting on 12/11
- 30% update to RACC (12/3) and BOS (12/20)
- Meeting with Historical Resources Commission on 1/10
- Design progression from 30% to 60%
- Carson Proud website updates, including illustrative plans and flyover video



30% RTC Comment Resolution



- Deceleration lanes/turn pockets:
 - Adding northbound right turn pocket at Koontz
 - Lengthening northbound right turn pocket at 5th
 - Extending southbound left turn at Eagle Station
 - Extending northbound left at Clearview
- Utilization of low plants for sight distance, safety, business visibility
 - Yes, incorporated into design
- Stop signs at driveways?
 - The driver of a vehicle about to enter or cross a highway from a private way shall yield the right-of-way to all vehicles approaching on such highway. (NRS 484B.260)

30% RTC Comment Resolution



- Northbound sweeping right at Stewart roundabout encourages high speeds
 - Decreased radius on NB right to Stewart
- Concerns about ending multi-use path mid-block
 - Addressed in 60% design- extends to Stewart
 - Refined transition for cyclists from multi-use path to lane at Stewart roundabout
- People don't drive roundabouts well at first
 - Developing roundabout educational video and other educational material





SHEET 1 APPION TO SNYDER

0 30 60 120

SOUTH CARSON STREET

CARSON CITY, NV

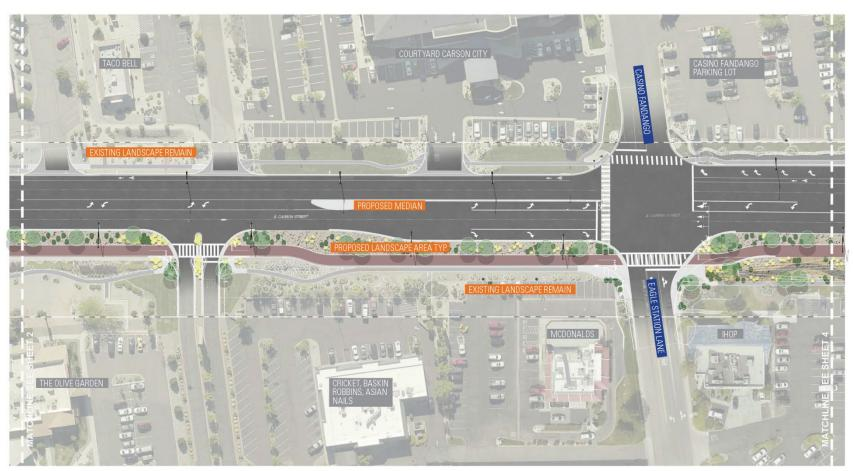




SHEET 2 SNYDER TO CLEARVIEW DRIVE







SHEET 3 CLEARVIEW DRIVE TO CASINO FANDANGO



SOUTH CARSON STREET CARSON CITY, NV





SHEET 4 CASINO FANDANGO TO KOONTZ



SOUTH CARSON STREET

CARSON CITY, NV





SHEET 5 MOSES & FRONTAGE ROAD



SOUTH CARSON STREET





SHEET 6 FRONTAGE ROAD

0 30 60

SOUTH CARSON STREET

CARSON CITY, NV





SHEET 7 FRONTAGE ROAD

0 30 60

SOUTH CARSON STREET CARSON CITY, NV





SHEET 8 FRONTAGE ROAD

0 30 60

SOUTH CARSON STREET CARSON CITY, NV





SHEET 9 FRONTAGE ROAD TO COLORADO ST

0 30 60

SOUTH CARSON STREET





SHEET 10 STATE RAILROAD MUSEUM



SOUTH CARSON STREET CARSON CITY, NV





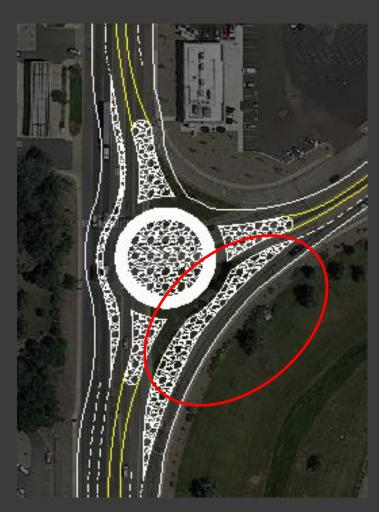
SHEET 11 SOUTHGATE APT TO STEWART



SOUTH CARSON STREET CARSON CITY, NV

Design Exhibit- Roundabout





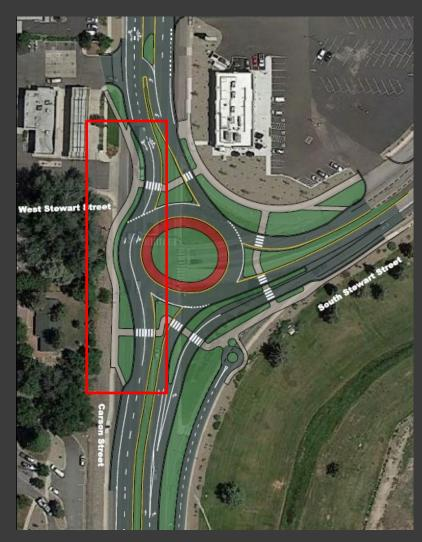
10% Design (Nov. 2018)



20% Design (Dec. 2018)

Design Exhibit- Roundabout





30% Design (Feb. 2018)



Future Curry Connection





SHEET 13 CARSON MALL

0 30 60

SOUTH CARSON STREET CARSON CITY, NV





SHEET 14 CARSON MALL TO 8TH ST



SOUTH CARSON STREET





SHEET 15 ARCO TO 5TH ST

0 30 60

SOUTH CARSON STREET CARSON CITY, NV

Schedule



- Design milestones:
 - May/June 2019- 90% design
 - July/August 2019- Final design
- Public meetings and workshops:
 - April 12, 2019- Project workshop at BRIC
- Board and committee updates (RACC, RTC, BOS):
 - April 2019- 60% design update
 - June/July 2019- 90% design update
- Construction
 - Start mobilizing end of 2019, construction early 2020
 - 9 to 12 month construction duration

Project Communication Tools



- CarsonProud.com
- Text subscription service
- Social media
- Tom Grundy, Project Manager tgrundy@carson.org
 775-283-7081







South Carson Complete Streets Project